Crop insurance as farmers adaptation for climate change risk on agriculture in Surakarta residency-Indonesia

Suryanto*, Evi Gravitiani and Akhmad Daerobi

Faculty of Economics and Business, Universitas Sebelas Maret, Surakarta, 57126, Indonesia Email: suryanto_feb@staff.uns.ac.id Email: egravitiani2000@gmail.com Email: ad94784@gmail.com *Corresponding author

Fitri Susilowati

Faculty of Economics, Universitas PGRI Yogyakarta, Indonesia Email: fitri.susilowati82@gmail.com

Abstract: This paper aims to examine variables that influence willingness to adaptation, besides to estimate production loss due to climate change. Specific goals can be split into three parts: the first step was to do mapping by geographic information systems (GIS). The second step was to assess economic losses by using production loss tools. Finally, the last step was identify the factors that affect farmers' decisions to adapt the climate changes risk. The research method used was a quantitative method by surveying areas classified as vulnerable to crop failure. There were 380 householders involved in this research. The approach used was the contingent valuation method (CVM). The results indicated that 128,154 hectares of agricultural land were vulnerable to natural disasters; whereas 41,704 hectares were vulnerable to drought. The estimated loss in these areas was more than 207 billion IDR, derived from the vulnerable agricultural land area to flooding or drought, and then multiplied by the potential loss of production. One policy to overcome injuries included crop insurance. However, the results revealed that 93% of respondents were not willing to pay premium of crop insurance. The willingness to pay for premium rate was less than 50,000 IDR per harvest period. It implies that the implementation of crop insurance in Indonesia still requires government subsidies.

Keywords: climate change; adaptation; crop insurance; willingness to pay; WTP; vulnerability; risk management; flood; drought; farmer.

Reference to this paper should be made as follows: Suryanto, Gravitiani, E., Daerobi, A. and Susilowati, F. (2020) 'Crop insurance as farmers adaptation for climate change risk on agriculture in Surakarta residency-Indonesia', *Int. J. Trade and Global Markets*, Vol. 13, No. 2, pp.251–266.

Biographical notes: Suryanto is a Lecturer of Environmental and Natural Resources Economics at Faculty of Economy and Business, Sebelas Maret University, Surakarta, Indonesia. His research interest is environmental and natural resources economics. His research group is influence of regional characteristics and risk perception of willingness to pay disaster insurance in D.I Yogyakarta and Asia pacific Economic Association Forum, Nanyang Technology University, 2012.

Evi Gravitiani is an Environmental Economist. Her doctoral degree is from Gadjah Mada University. She is a Head of Magister Economics and Development Studies in Universitas Sebelas Maret, Indonesia. Her research interests include water pollution and its impact to human health.

Akhmad Daerobi is a Lecturer of Agricultural, Rural Area, and Institutional Economy at Faculty of Economy and Business, Sebelas Maret University, Surakarta, Indonesia. His research interest is community empowerment and research group is institutional and human resources.

Fitri Susilowati is a Lecturer of Financial Management in Universitas PGRI Yogyakarta. She is also a student in Doctoral Program of Economics UNS.

This paper is a revised and expanded version of a paper entitled 'Crop insurance scheme development to reduce the negative impact of climate change' presented at *APEA 9th Annual Conference*, Osaka, Japan, 27–28 July, 2013.

1 Introduction

1.1 Background

The world has induced the phenomenon of global warming since 1950 (Treut et al., 2007). Global warming is characterised by an increase in carbon dioxide caused by accelerating economic activity in recent years. Unsustainable economic growth strategies that conduct most of the countries tend to ignore environmental problems. Based on study of Chouaïbi and Abdessalem (2011) reported that high consumption of electricity energy has affected positively to economic growth in Tunisia. The impact of high economic growth has adverse risks, such as climate change.

The risk of climate change will not only affect national food security but also farmers' welfare. Based on the research conducted by Gravitiani and Suryanto (2017), climate changes have caused 41,704 hectares field in Surakarta to be vulnerable to drought and 62,365 hectares field in Surakarta to be susceptible to flood. The potency of farmers' loss was 207 billion IDR for each planting period when harvest failure.

Ownership of land by farmers in Java are not broad significantly; most of them only have less than 500 m (BPS, 2019). Besides the physical characteristic, their level of education is still low actually and they do not have extensive knowledge consequently. Therefore, they do not have broad market access and the ability to avoid the adverse risks of climate change. Based on this condition, the risk reduction associated with farmers capability is still needed assistance and improvement.

The strategies undertaken by farmers in Indonesia include diversifying crops, such as rice and corn. The other plans are selling products periodically, making loans to the

informal sector, or even selling assets that they already have, such as livestock of sale products (Wollenberg et al., 2016; Alam et al., 2017). According to Gravitiani and Suryanto (2017), the reduction in the risk of climate changes in Surakarta Residency was mostly made through shifting assets owned by farmers. Nearly 50% of recognise of farmers that they had to sell their assets to cover losses. Another interesting fact was that 94% of farmers refused to join in to participate in crop insurance. According to respondents, they did not understand crop insurance schemes, and even they did not know that the government provided subsidies for them to pay premiums.

Crop insurance is a type of disaster risk management by transferring risk to other parties. Strategy with portfolio management is still constrained by several factors such as limitation of understanding and knowledge about disaster risk management and climate change. The program to provide the crop insurance scheme is realised by partnering with insurance company. The Ministry of Agriculture conducted a pre-implementation test for crop insurance in October 2012 with an area of 1000 hectares in each area. The success of this program depends on the accurate market analysis, which consists of the report on the demand side (farmers) and the supply side (insurance company).

Based on the preliminary explanation, this research tried to analysis of how much IDR that farmers want and willing to pay premiums. This analysis is useful as basis for calculating how much subsidy is needed by the government. To increase farmers participation in insurance, an analysis of factors influencing willingness to pay (WTP) for adaptation is also needed. Based on this analysis it can be determined what kind of policies that needed by the government to increase awareness of farmers awareness and guaranty for sustainability of insurance programs.

1.2 Specific objectives

This research aimed to map vulnerable areas to flood and drought in Surakarta Residency. Based on the map, it will evaluate the impact of disaster such as flood also drought on agriculture land. After valuation has been finished, we tried to analyse the variables that determine farmers' choice to make an adaptation. The last objective was to determine the factors that affect to adaptation.

1.3 Urgency of research

Although it has been realised that climate change harms the agricultural sector, risk reduction efforts have not been optimal. Farmers are the most vulnerable because of climate change, so this research focuses on how farmers can reduce the risk.

Crop insurance is a form of adaptation that has been developed in several countries, such as Thailand, China, and Australia. Crop insurance is useful to promote community empowerment because this scheme involves participation of farmers. Thus the role of government will be reduced or even disappear in the long run. Farmers are also will be able to reduce the risk of decline in production and incomes, as well as to secure capital for the next planting season.

2 Literature review

The leading cause of climate change is increasing in the earth's average temperature on earth. It indicates by increasing in the amount of greenhouse gas (GHG) emissions in the atmosphere. Extreme events that can be encountered, for example, an area that is experiencing heating, but other regions experiencing significant cooling. Due to the irregularity of this climate phenomenon, the climate can be colder and hotter than usual. In addition, it can also create chaotic weather phenomena, including erratic rainfall, dramatic changes in wind direction, etc. (Ochieng et al., 2016).

Research on how to cope with changes made by Kang et al. (2017) and Alhassan and Hadwen (2017), both of Kang et al. (2017), Alhassan and Hadwen (2017) state that adaptation strategies develop adaptation strategies for climate change in infrastructure and other resources. Adaptation strategies through the following actions:

- create inventory and eliminate potential risks in land and air resources
- adjust and improve facilities and infrastructure focusing on changes in hydrological and air resource potential management
- enhance marketing systems and production management systems mainly cropping patterns, types and varieties of plants, and soil treatment systems.

Crop insurance products are generally categorised as micro-insurance schemes, which are called to serve small-scale farmers. Farmers with limited land are more vulnerable when they experience crop failure due to climate change. When crop failure, they are more susceptible to disease, accidents, disability, loss of property. Farmers are also vulnerable to unemployment due to limited skills outside the agricultural sector. Furthermore, poverty and vulnerability to risk can cause poor people to drown in worse conditions (Fosu-Mensah et al., 2012).

Peasant communities are considered unable to pay the premiums required in premiums of crop insurance. Fosu-Mensah et al. (2012) also stated that self-insurance is used to copy risks such as selling cattle or goats, jewellery, crop reserves, or doing other work outside the main job in developing countries. At least two research conducted by Ali and Erenstein (2017) and Abugri et al. (2017) showed a similar trend.

2.1 Agricultural insurance (crop insurance)

The agricultural insurance program in Indonesia is still in the initial stages of implementation. This program began in 2015 by Regulation of the Minister of Agriculture No. 40/Permentan/SR.230/7/2015 and it was operated in limited regions. Investigation about agricultural insurance, especially in Indonesia, has not been done much as in countries such as Japan and Thailand. The provision of subsidised insurance premiums in Indonesia is also still under evaluation to determine the optimal level.

As the agriculture sector in a developing country, in Indonesia, it is still traditionally carried out, and farmers' ability to avoid risk is still low. This statement is supported by Altieri and Nicholls (2017), Roco et al. (2015) and Reidsma et al. (2010).

2.2 Previous researches

Sumaryanto and Nurmanaf (2007) have stated that the government's role in the development of agricultural insurance is crucial. The development of crop insurance as influencing inflow requires commitments, policies, programs, reliable and consistent political support (Zaytsev, 2016). The principal pillars of agricultural insurance design include essential elements, primary structure, and necessary requirements. Meanwhile, Wang et al. (2015) stated that the role of the government is recommended to increase the number of agricultural insurance premiums. Part of government is needed because the people's interest in participating in insurance is still low.

The linkages between climate change and food production is very strength. Wheeler and Von Braun (2013) researched the relations of climate changes and crop productivity. Furthermore, Ruminta (2016) explained the negative trend quantity of production of farmers in Bandung regency. Their research indicated the development of adaptation and mitigation for climate changes and agricultural adaptation program have to be prepared until 2050. The results indicated that the changes in air temperature have a more significant potential of a negative impact than the differences in precipitation in affecting the surplus (deficit) of the Indonesian food supply.

Investigation of the probability between agricultural and non-agricultural households to adapt was done by Hazarika and Yasmin (2018). Likelihood or tendency of variables was used as predictive variables such as household variables, main domestic work, access to agricultural income, formal education, years of farming experience, distance to the nearest financial institution, total, total consumption expenditure, and full land ownership. The results of this research were significant financial problems for those who have access to non-agricultural income. Barkah and Raharja (2018) stated from supply side, product of crop insurance should have standardising of pricing and quality of services.

The researches related to the adaptation for natural disaster insurance have been conducted by Kousky et al. (2018) in USA; Quandt and Kimathi (2015, 2016) in Kenya and Wang et al. (2015) in China. Quanth and Kimathi (2015) focused on how the population could adapt because of climate changes and the importance of local knowledge. This research examined which was the most vulnerable whether the three livelihood options are keeping camels, business, or modern agriculture. The results showed that the three types could be maintained for many reasons. Keeping camels were taken because more resistant during the dry season. Business and modern agriculture were not too dependent on the weather, and they can improve food security and income. Local wisdom of the community must continue to be maintained because it makes the community stronger.

The variables used to estimate the WTP amount are carried out by Fahad and Jing (2018). Multiple linear regression models were used to the testing of construction validity and reliability of WTP estimates. These variables are severity, types of plants planted, income levels, education levels, length of farming, and levels of public awareness about climate changes. Previous researches used similar variables that used by Fahad and Jing (2018), they have been done by Suryanto et al. (2012) and Arshad et al. (2016).

3 Research method

3.1 Data

The spatial data is needed to figure out the areas that categorised as vulnerable to floods or droughts caused by extreme weather. The information is included: Regional map of Surakarta Residency with 1:25 000 scale based on RBI; geological map sheet of Surakarta Residency with 1:100,000 scale; data of high point areas in Surakarta Residency; information of roads; information of rivers; information of land use; flood inundation data for Surakarta Residency; river discharge data; data of rainfall in Surakarta Residency; and data of soil infiltration in Surakarta Residency.

This research utilise secondary data generated from various source such as Central Bureau of Statistics (BPS); The Bureau of Meteorology and Geophysics (BMKG); National Board of Planning (Bappenas), Public Work, Ministry of Agriculture, Local Government in Surakarta Regency, and other relevant institutions.

3.2 Sampling method

All farmer household of farmers (HH) who lived in vulnerable area due to climate change in Surakarta Residency are become population. Heads of household were chosen as the unit of analysis because they assumed to be the decision-maker in the family. The number of samples used was decided by following the tables compiled by Krejcie and Morgan (1970) in Sekaran (1992). Based on Krijcie and Morgan table, there were 380 respondents.

3.3 Analysis tools

This research employs several methods such as Economic Valuation using contingent valuation method (CVM) approach.

3.3.1 Geographic information systems

Geographic information system (GIS) method was chosen because in this research it did not try to explain temporal influences and did not require 3D images. GIS in this research was only needed to simulate areas that have a level of vulnerability based on influencing factors. Meanwhile, CVM is a stated preference approach to asking for willingness to pay for goods/services that have no market price (Abugri et al., 2017; Suryanto et al., 2017; Fahad and Jing, 2018).

3.3.2 Valuation of loss in production

Climate changes impact such as flood will affect to farmers negatively. The number of losses caused by natural disasters can be detected from the switch (decrease) in productivity. Previous study proved that flood and drought may cause total crop failure for farmers as they did in the Southern Kulonprogo, a regency in Yogyakarta Province (Saptutyningsih and Suryanto, 2011) and also in Ghana (Abugri et al., 2017).

The potential of losses that caused by climate change impact can be predicted using the following model:

Crop insurance as farmers adaptation for climate change risk on agriculture 257

$$LP = f(A \times K) \tag{1}$$

LP: agricultural harvest of potential loss due to climate change

A: land area that is potentially affected by flooding or drought

K: estimation of the expected loss per hectare.

After economic valuation of potential loss that suffered by farmers, the next step is to analyse the factors that affect to avoid the negative risk due to climate change. CVM is an approach to determine the WTP to reduce losses due to flood and drought. CVM is a method to estimate value; especially for respondents to provide the number they want to pay with certain obstacles.

According to discussing of previous research and theory, we tried to analyse to WTP's variables together with other variables. The independent variables include perceptions of disaster risk, income levels of respondents, education levels attained, types of disaster, and county of residence (dummy variables).

Model of WTP equation has been adapted from Arshad (2016). WTP could be predicted by some independents variables as follows:

$$WTP_{i} = a_{0} \sum_{k=1}^{11} \beta_{1} x_{i1} + \beta_{2} x_{i2} + \beta_{3} x_{i3} + \beta_{4} x_{i4} + \beta_{5} x_{i5} + e$$
⁽²⁾

Variables

WTP	=	The amount of IDR that the respondent received to pay the crop insurance premium that can be claimed when the crop fails due to flooding and drought
$X_1 = \text{Percept}$	=	Respondent's perception according to potential risk due to climate change (flood or drought).
$X_2 = $ Education	=	Respondent's level of formal education that have been reached.
$X_3 =$ Income	=	Respondent's total income that earned per month including by the earning member of households.
$X_4 = \text{Region}$	=	Dummy variables to distinguish the region vulnerable to drought and floods.
$X_5 = Types$	=	Dummy variables to distinguish the types of droughts and floods

4 Analysis and discussion

4.1 Descriptive analysis and GIS

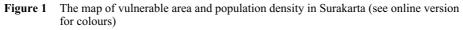
Based on data Department of Public Works (2010), the total area of Bengawan Solo watershed is $\pm 19,778 \text{ km}^2$; it can be divided into four subwatershed (Sub-DAS). The parts of subwatershed: the first part is Bengawan Solo watershed with a total area of $\pm 16,100 \text{ km}^2$ and the second is Grindulu Lorog rivers and watershed in Pacitan with a total area respectively $\pm 1517 \text{ km}^2$. The third is small basin in the north coast $\pm 1441 \text{ km}^2$ approximately; The fourth is the smallest subwatershed, it namely, Kali Lamong catchment area, with a total area of $\pm 720 \text{ km}^2$.

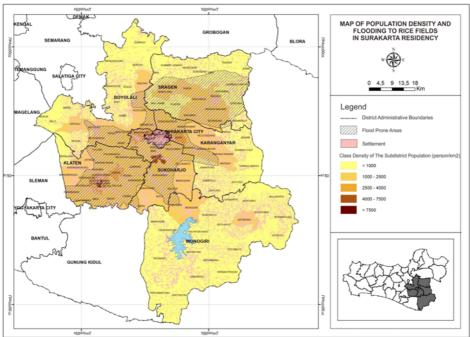
The Bengawan Solo watershed includes upstream region (Wonogiri, Karanganyar, Sukoharjo, Sragen) and the downstream area around Bojonegoro, Ngawi, and Madiun. The city of Bengawan Solo upstream area and Madiun river covers $\pm 6072 \text{ km}^2$ and

3755 km² respectively. The upstream of Bengawan Solo and Madiun River from Merapi volcano (±2914 masl), Merbabu mountain (±3142 masl), and Lawu mountain (±3265 masl), while the downstream that covered by Bengawan Solo is ±6273 km². Administratively, the watershed of Bengawan Solo covers 17 regencies including Boyolali, Klaten, Sukoharjo, Wonogiri, Karanganyar, Sragen, Blora, Rembang, Ponorogo, Madiun, Magetan, Ngawi, Bojonegoro, Tuban, Lamongan, Gresik, and Pacitan, and three municipalities including Surakarta, Madiun, and Surabaya.

Bengawan Solo watershed is located in a tropical area dry season. It around May to October periodically while rainy season since November – April. The average of humidity is 80%, and the average temperature is 26.7° C monthly. The other characteristics are the monthly average of sunshine approximately 6.3 h, and the monthly average of wind speed is 1.2 m/s (Department of Public Works, 2010).

Based on GIS results in Figure 1, Boyolali and Karanganyar regency are known to have a lower level of risk than other areas in Surakarta Residency. In general, Wonogiri regency has a low-risk level, but some districts are vulnerable to drought and flood. Anticipation can be performed by people who live in the areas exposed to disasters by making adaptation or mitigation.





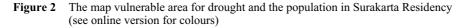
Source: GIS estimation result

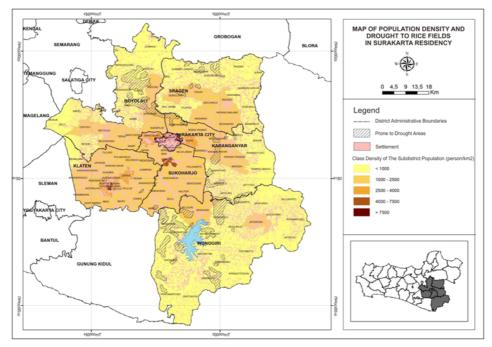
Based on Figure 1, although all regencies in the city of Surakarta have the potential to experience the risk of inundation during heavy rain, the riskiest located in Pasar Kliwon District. Most areas in Sukoharjo, Klaten, and Sragen Regency also have the potential to have flood-prone regions, mainly due to high rainfall and overflows from the Bengawan

Solo River. Sukoharjo and Sragen regencies are vulnerable to flooding because Bengawan Solo passes through these areas.

The vulnerable areas in Surakarta municipality mostly are residential and not paddy fields, area, different from Sukoharjo, Klaten, and Sragen mostly are paddy fields. Analyse of GIS result determine the area vulnerable to flood whether located in paddy fields or resettlement.

The areas with drought risk in Surakarta are presented in Figure 2. Result of GIS was showed that the regions with drought risk, although not as wide as the areas with flood risk, spread in almost all Surakarta areas. Most of the areas with drought risk are rice fields located in Wonogiri Regency, Karanganyar Regency, and Boyolali Regency. Wonogiri is a regency that has the widest area when affected by drought. Meanwhile, Klaten and Sukoharjo are two regency areas without drought risk.





Source: GIS estimation result

Crop insurance was offered to farmers as a scheme to decrease their risks due to climate change. When farmers experienced losses in their harvest caused by climate change, then they could claim the insurance company. The questionnaires were distributed to respondents to understand their willingness to pay a crop insurance premium. The analysis result can be seen in Table 1.

Based on Table 1, as almost the farmers in developing countries, willingness to pay premiums is still low. Majority of the respondents (93.29%) are not willing to purchase the premium of crop insurance and only 6.71% answer yes. Further analysis, in Table 2 shows of options their willingness to reduce the risk of climate change. Their possibilities

are represented through: utilising informal credits, save and sell harvest gradually, private saving from non-farming income. Following are the types of mitigation performed by respondents to reduce the risk of the natural disaster.

 Table 1
 Identification respondent's willingness to pay crop insurance premium

Category	Willingness	Number of respondents	Percentage (%)
Ι	No	348	93.29
II	Yes	25	6.71
	Total	373	100

Source: Primary data processing

 Table 2
 Types of adaptation to coping flood and drought in Surakarta residency

No.	Adaptation option	Number of respondents	Percentage (%)
1	Store harvest it in a warehouse and then sell it when needed	57	15.28
2	A reserve of personal funds from the allowance	153	41.01
3	Through informal credit scheme	101	27.07
4	Sell owned cattle	58	15.54
	Total	373	100

Source: Primary data processing

4.2 Economic valuation of losses caused by flood and drought

Based on data from the Village Potential Statistics (Podes) in 2008, it can be seen that the area of land for rice fields is almost the same for housing and yard designation. According to Podes 2008, the total farming area of Surakarta Residency is 526,700 hectares consisting of 169,857 hectares of rice fields or 32.02% of the entire area. Meanwhile, space for housing and yards is 34% and 32% of the total area, respectively.

Potential losses suffered by farmers can be estimated or calculated through the level of disaster risk on agricultural land due to flooding or drought. The level of risk can be measured based on the level of probability and the magnitude of the impact.

Table 3 shows the vulnerable area of rice fields to flood and drought based on GIS estimation. According to Table 3 informs that 36.71% of Surakarta having vulnerable areas to flood is paddy fields, whereas, the areas that have drought vulnerable is 24.54% of the total rice field area. Therefore, the width of the drought vulnerable area is not as extensive as flood vulnerable areas.

The potential loss by farmers in Surakarta Residency is predicted by the amount of squares of areas that are a vulnerable to flood and drought. Calculation the potency of loss is $Qx = f(A \times Pt)$, this formula is modified into $LP = f(A \times L)$, in which LP Potency of Loss, A = the squares of the area, L = the loss per hectare. It was assumed if a farmer's suffer harvest failure per hectare. If the area that vulnerable to flood is 62,364 hectares and vulnerable areas to drought are 41,703 hectares, then the loss can be computed as Table 4.

 Table 3
 Agricultural land of flooding and drought risk area in Surakarta residency

Potential risk of flood or drought	Square(ha)	Percentage
Potential risk area to drought	41,703	24.54
Non-potential risk area to drought	128,153	75.45
Potential area to flood	62,364	36.71
Non-potential area to flood	107,492	63.29
Total of agricultural land	169,857	100

Source: Estimation by GIS

 Table 4
 Potential loss caused by flooding and drought in Surakarta residency

Potential risk of flooding/drought	Squares (ha)	Loss (million IDR)
Potential risk of drought	41,703	83,407
Potential risk of flooding	62,364	124,728
Total		208,137

Source: Processed data

Table 4 indicates that the potential loss experienced by farmers is 208,137 million IDR or about 208 billion IDR per failed harvest. Calculation in Table 4 is based on the assumption that farmers' loss per acre is 2 million IDR.

4.3 WTP of adaptation efforts

Some variables in this model consist of three categories, they are physical, socioeconomic, and farmer's perception. They have been estimated to prove what variables affect WTP adaptation. Physical variables used in this research is squares of paddy fields, then socioeconomic variables are represented by education level and income level. Variables that including into individual perception was used risk perception due to climate change.

Table 5 indicates that respondents' willingness to make adaptation were affected by levels of income, levels of education, types of disaster, and the respondents' residency. Squares of area (ownership of land) and respondent of risk perception did not affect respondents' willingness to perform adaptation expenditures.

The income level has a positive effect on the WTP, meaning that when the respondent's income increases, the WTP will also increase (Wong and Zeng, 2015). The level of education turned out to have a positive influence to increase WTP. The results of this study are following several previous studies, such as Song et al. (2012), Suryanto and Kuncoro (2012) and Rulleau et al. (2015).

The diversity in respondents' location has a significant influence on the willingness to adapt. The respondents living in Sragen Regency slightly have different WTP for adaptation from the respondents living in Karanganyar and Sukoharjo. The difference in the WTP for adaptation is due to the differences in the frequency of flood and drought, occurrence, see also Fan and Davlasheridze (2016).

Two variables that do not affect WTP are ownership of land and perception of risk. In the study area, the area factor does not have a positive impact on crop insurance

because some farmers only work as farmers, so it is not a decision-maker. Variable of risk perception does not influence considerably to the WTP; it probably can be explained that crop insurance is a new product. As a new product, insurance crop still needs a further introduction and market awareness (Hendrawan and Nugroho, 2018).

		Equ	ation
		Model 1	Model 3
Variable	Definition of variables	Full Model	Best Model
PERCEPTION	Respondent risk perception to climate	0.001	_
	change	(0.507)	
L_Large	Squares of paddy fields area	-0.000	_
		(-1068)	
LINCOME	Income level per month	1.058	1.058**
		(1207)	(21.177)
PDDK	Highest education level	0.010	0.003**
		(1.691)	
Disaster2	Dummy for drought	0.001	-
		(0.271)	
Region2	Dummy for Region 2	0.004	0.006*
		(0.692)	(1202)
Region3	Dummy for Region 3	0.010	0.125**
		(1.482)	(2.505)
Region4	Dummy for Region 4	-0.006	_
		(-0.563)	
Constant		-1813	-1783
R^2		0.613	0.612
Adjusted R ²		0.603	0.607
F statistic		63.618	115.475
Classical	Heterocedasticity	Hetero	-
assumption test	Multicolinearity	_	_

 Table 5
 Variables that influence WTP of adaptations efforts

[*significant at level $\alpha = 5\%$ or 0.05, **significant at level $\alpha=10\%$ or 0.1, (...) = *t* statistic value].

Source: Primary data estimation result

Levels of education have a significant and positively affect to WTP for adaptation effort. Impact of increasing level of respondent's education will increase the willingness to do adaptation. When the respondents have higher education level, they probably will have wider experience and insights, including in receiving new information on mitigation. Impact of the education level to WTP also be reported by in China (Song et al., 2012; Fan and Davlasheridze, 2016).

This research showed that types of disasters failed to be distinguished amount of WTP significantly for farmers who experience flood and drought. They assumed that

flood and drought have the same effect on WTP for adaptation. Previous research by Weichselgartner and Pigeon (2015) and Pandey et al. (2018) found that variables of individual knowledge toward disaster risk more significant than different type of disaster risk.

5 Conclusions and implications

5.1 Conclusion

After discussing both of the variables that affect to WTP significantly or not, this research can be concluded that:

The areas that are considered vulnerable to flood are Surakarta, Sukoharjo, and Sragen. Municipality of Surakarta mainly covered by a residential area, therefore the potential loss in the agricultural sector is not significant, different with the area vulnerable to flood in Sragen Regency and Sukoharjo Regency. Meanwhile, the area in regencies that included into vulnerable to drought mostly are located in Wonogiri, Boyolali, and Sragen.

The potential loss experienced by farmers when there a risk of flooding and drought struck is 207,137,000,000 IDR (207 billion IDR). The areas vulnerable to flood and drought, based on SIG calculation, were 62,365 hectares (flood) and 41,704 hectares (drought).

WTP of farmers to do adaptation are the levels of income, levels of education, types of disaster, and the disaster area. The adaptation options was performed through, among others: saving grains in the barn and sell them gradually, using informal credit (neighbour or money lenders), and farming diversified such as cattle. It is recommended to consider the investigation result that most respondents' are not willing to buy premium crop insurance (approximately 95%). The amount of money they were willing to prepare to do adaptation of potential loss was very low at less than 50 million IDR.

5.2 Implication

The areas identified as vulnerable to flood and drought should perform anticipation to reduce the risk of potential loss. The expectations that can be taken are measuring structural and non-structural actions. The structural measures to cope with flood such as the revitalisation and development of dam for Bengawan Solo, while the non-structural measures can be performed through improving the dissemination of disaster awareness. The community can be involved in the mitigation measures integrated into a coordinated mitigation measure by the government, such as disaster insurance.

The potential loss of 208 billion IDR is significant. Most of the farmers with low-income experience negative effect from climate changes. If the damage cannot be anticipated, then farmers may experience a decline in their assets. Climate changes have the potential to decrease the level of farmers' welfare.

Awareness of farmers to do adaptation such as crop insurance is still meager. The farmers are still need improve their understanding for negative impact on climate change. In short term, government policy to support the subsidy for crop insurance are good decisions. Perhaps after three until five years crop insurance has been conducted,

the evaluation for this program is needed. The next research is investigation on potential of moral hazard from respondents according the subsidy program on crop insurance.

Acknowledgements

This part of research is funded by Minister of Research, Technology, and Higher Education (Menristek-Dikti) Republic of Indonesia.

References

- Abugri, S.A., Amikuzuno, J. and Daadi, E.B. (2017) 'Looking out for a better mitigation strategy: smallholder farmers' willingness to pay for drought-index crop insurance premium in the Northern Region of Ghana', *Agriculture and Food Security*, Vol. 6, No. 1, pp.1–9, https://doi.org/10.1186/s40066-017-0152-2
- Alam, G.M.M., Alam, K. and Mushtaq, S. (2017) 'Climate change perceptions and local adaptation strategies of hazard-prone rural households in Bangladesh', *Climate Risk Management*, Vol. 17, https://doi.org/10.1016/j.crm.2017.06.006
- Ali, A. and Erenstein, O. (2017) 'Assessing farmer use of climate change adaptation practices and impacts on food security and poverty in Pakistan', *Climate Risk Management*, Vol. 16, pp.183–194, https://doi.org/10.1016/j.crm.2016.12.001
- Altieri, M.A. and Nicholls, C.I. (2017) 'The adaptation and mitigation potential of traditional agriculture in a changing climate', *Climatic Change*, https://doi.org/10.1007/s10584-013-0909-y
- Barkah, C.S.A. and Raharja, S.J. (2018) 'Analysis of marketing strategies and competitive advantages of two producers special foods in garut', *International Journal of Trade and Global Markets*, Vol. 11, Nos. 1-2, pp.87–97, https://doi.org/10.1504/Ijtgm.2018.092480
- BPS (2019) Luas Lahan Sawah Di Indonesia, https://www.bps.go.id/linkTableDinamis/ view/id/895, diakses tanggal 24 Agustus 2019.
- Chouaïbi, N. and Abdessalem, T. (2011) 'Causality between electricity consumption and economic growth in Tunisia: policy implications', *International Journal of Economic Policy in Emerging Economies*, Vol. 4, No. 3, pp.211–226, https://doi.org/10.1504/Ijepee.2011.040915
- Department of Public Works (2010) 'No. 266/KPTS/UM/2010 tentang', Pola Pengelolaan Sumber Daya Air Wilayah Sungai Bengawan Solo.
- Fahad, S. and Jing, W. (2018) 'Evaluation of Pakistani farmers' willingness to pay for crop insurance using contingent valuation method: The case of Khyber Pakhtunkhwa province. *Land Use Policy*, Vol. 72, pp.570–577, December, https://doi.org/10.1016/j.landusepol. 2017.12.024
- Fan, Q. and Davlasheridze, M. (2016) 'Flood risk, flood mitigation, and location choice: evaluating the national flood insurance program's community rating system', *Risk Analysis*, https://doi.org/10.1111/risa.12505
- Fosu-Mensah, B.Y., Vlek, P.L.G. and MacCarthy, D.S. (2012) 'Farmers' perception and adaptation to climate change: a case study of Sekyedumase district in Ghana', *Environment, Development* and Sustainability, https://doi.org/10.1007/s10668-012-9339-7
- Gravitiani, E. and Suryanto (2017) 'Valuing the economic impact of flood mitigation in central java, Indonesia', *Journal of Business and Economics Review*, Vol. 2, No. 1, pp.49–55.
- Hendrawan, D. and Nugroho, D.A. (2018) 'Influence of personality on impulsive buying behaviour among Indonesian young consumers', *International Journal of Trade and Global Markets*, https://doi.org/10.1504/IJTGM.2018.092489

- Kousky, C., Michel-Kerjan, E.O. and Raschky, P.A. (2018) 'Does federal disaster assistance crowd out flood insurance?', *Journal of Environmental Economics and Management*, Vol. 87, pp.150–164, https://doi.org/10.1016/j.jeem.2017.05.010
- Pandey, R., Kumar, P., Archie, K.M., Gupta, A.K., Joshi, P.K., Valente, D. and Petrosillo, I. (2018) 'Climate change adaptation in the western-himalayas: household level perspectives on impacts and barriers', *Ecological Indicators*, p.84, https://doi.org/10.1016/j.ecolind.2017.08.021
- Quandt, A. and Kimathi, Y.A. (2016) 'Adapting livelihoods to floods and droughts in arid Kenya: local perspectives and insights', *African Journal of Rural Development*, Vol. 1, No. 1, pp.51–60.
- Reidsma, P., Ewert, F., Lansink, A.O. and Leemans, R. (2010) 'Adaptation to climate change and climate variability in European agriculture: the importance of farm level responses', *European Journal of Agronomy*, https://doi.org/10.1016/j.eja.2009.06.003
- Roco, L., Engler, A., Bravo-Ureta, B.E. and Jara-Rojas, R. (2015) 'Farmers' perception of climate change in mediterranean Chile', *Regional Environmental Change*, Vol. 15, No. 5, https://doi.org/10.1007/s10113-014-0669-x
- Rulleau, B., Rey-Valette, H. and Hérivaux, C. (2015) 'Valuing welfare impacts of climate change in coastal areas: a french case study', *Journal of Environmental Planning and Management*, https://doi.org/10.1080/09640568.2013.862492
- Ruminta, R. (2016) 'Analisis penurunan produksi tanaman padi akibat Perubahan iklim di kabupaten bandung jawa barat analysis of decreasing production of paddy due to climate change in bandung district west java pendahuluan', *Kultivasi*, Vol. 15, No. 1, pp.37–45.
- Saptutyningsih, E. and Suryanto (2011) 'Hedonic price approach of flood effect on agricultural land', *Economic Journal of Emerging Markets*, Vol. 3, No. 1, pp.87–96.
- Sekaran, U. (1992) Research Methods for Business, 3rd ed., Southern Illionis University.
- Song, Q., Wang, Z. and Li, J. (2012) 'Residents' behaviors, attitudes, and willingness to pay for recycling e-waste in Macau', *Journal of Environmental Management*, https://doi.org/10.1016/ j.jenvman.2012.03.036
- Sumaryanto, S. and Nurmanaf, A.R. (2007) 'UNTUK USAHATANI PADI DI INDONESIA strategic development of agricultural insurance on rice farming in Indonesia', *Forum Penelitian Agro Ekonomi*, Vol. 25, pp.89–104.
- Suryanto and Kuncoro, M. (2012) 'Risk perception and economic value of disaster mitigation', South East Asian Journal of Management, https://doi.org/10.21002/seam.v6i2.1319
- Suryanto, S., Kuncoro, M. and Sartohadi, J. (2012) 'Phisical characteristics and disaster risk perception correlation at bantul regency', *Economic Journal of Emerging Markets*, Vol. 4, No. 1, pp.76–86.Retrieved from https://journal.uii.ac.id/JEP/article/view/3177/2891
- Suryanto, S., Gravitiani, E. and Susilowati, F. (2017) 'Vulnerability and willingness to pay for coping with flood in klaten regency, central java, Indonesia', *Journal of Business and Economics Review*, Vol. 2, No. 2, pp.38–44.
- Treut, L., Somerville, R., Cubasch, U., Ding, Y., Mauritzen, C., Mokssit, A. and Kingdom, U. (2007) Le Treut et al_Historical Overview of Climate Change Science.pdf
- Wang, K., Zhang, Q., Kimura, S. and Akter, S. (2015) 'Is the crop insurance program effective in China? evidence from farmers analysis in five provinces', *Journal of Integrative Agriculture*, Vol. 14, No. 10, pp.2109–2120, https://doi.org/10.1016/S2095-3119(14)60842-X
- Weichselgartner, J. and Pigeon, P. (2015) 'The role of knowledge in disaster risk reduction', International Journal of Disaster Risk Science, https://doi.org/10.1007/s13753-015-0052-7
- Wheeler, T. and Von Braun, J. (2013) 'Climate change impacts on global food security', Science, https://doi.org/10.1126/science.1239402

- Wollenberg, E., Vermeulen, S.J., Girvetz, E., Loboguerrero, A.M. and Ramirez-Villegas, J. (2016) 'Reducing risks to food security from climate change', *Global Food Security*, Vol. 11, pp.34–43, https://doi.org/10.1016/j.gfs.2016.06.002
- Wong, M. and Zeng, X.Y. (2015) 'Price and quality of remanufactured products related to consumer behaviour', *International Journal of Trade and Global Markets*, https://doi.org/ 10.1504/ijtgm.2015.067970
- Zaytsev, Y. (2016) 'Diagnostics of foreign direct investments inflow in Russian federation: theoretical and practical issues', *International Journal of Trade and Global Markets*, Vol. 9, No. 2, pp.170–181, https://doi.org/10.1504/IJTGM.2016.076316

Crop insurance as farmers adaptation for climate change risk on agriculture in Surakarta residency Indonesia by Evi Gravitiani

Submission date: 12-Oct-2020 02:41PM (UTC+0700) Submission ID: 1412670477 File name: Suryanto_2020_IJTGM_11966_PPV_1.pdf (799.06K) Word count: 6516 Character count: 35449 Int. J. Trade and Global Markets, Vol. 13, No. 2, 2020

Crop insurance as farmers adaptation for climate change risk on agriculture in Surakarta residency-Indonesia

Suryanto*, Evi Gravitiani and Akhmad Daerobi

Faculty of L34 pomics and Business, Universitas Sebelas Maret, Surakarta, 57126, Indonesia Email: suryanto_feb@staff.uns.ac.id Email: egravitiani2000@gmail.com Email: ad94784@gmail.com *Corresponding author

Fitri Susilowati

Faculty of Economics, Universitas PGRI Yogyakarta, Indonesia Email: fitri.susilowati82@gmail.com

Abstract: This paper aims to examine variables that influence willingness to adaptation, besides to estimate production loss due to climate change. Specific goals can be split into three parts: the first step was to do mapping by geographic information systems (GIS). The second step was to assess economic losses by using production loss tools. Finally, the last step was identify the factors that affect farmers' decisions to adapt the climate changes risk. The research method used was a quantitative method by surveying areas classified as vulnerable to crop failure. There were 380 householders involved in this research. The approach used was the contingent valuation method (CVM). The results indicated that 128,154 hectares of agricultural land were vulnerable to natural disasters; whereas 41,704 hectares were vulnerable to drought. The estimated loss in these areas was more than 207 billion IDR, derived from the vulnerable agricultural land area to flooding or drought, and then multiplied by the potential loss of production. One policy to overcome injuries incluing l crop insurance. However, the 139 ts revealed that 93% of respondents were not willing to pay premium of crop insurance. The willingness to pay for premium rate was less than 50,000 IDR per harvest period. It implies that the implementation of crop insurance in Indonesia still requires government subsidies.

Keywords: climate change; adaptation; crop insurance; willingness to pay; WTP; vulnerability; risk management; flood; drought; farmer.

Reference to this paper should be made as follows: Suryanto, Gravitiani, E., Daerobi, A. and Susilowati, F. (2020) 'Crop insurance as fart 3's adaptation for climate change risk on agriculture in Surakarta residency-Indonesia', *Int. J. Trade and Global Markets*, Vol. 13, No. 2, pp.251–266.

Copyright © 2020 Inderscience Enterprises Ltd.

251

Biographi 3 notes: Suryanto is a Lecturer of Environmental and Natural Resources Economics at Faculty of Economy and Business, Sebelas Maret University, Surakarta, Indonesia. His research interest 15 environmental and natural resources economics. His research group is influence of regional characteristics and risk perception of willingness to pay disaster insurance in D.I Yogyakarta and Asia pacific Economic Association Forum, Nanyang Technology University, 2012.

Evi Gravitiani is an Environmental Economist. Her doctoral degree is from Gadjah Mada University. She is 63 Head of Magister Economics and Development Studies in Universitas Sebelas Maret, Indonesia. Her research interests include water pollution and its impact to human health.

Akhmad 128 obi is a Lecturer of Agricultural, Rural Area, and Institutional Economy at Faculty of Economy and Business, Sebelas Maret University, Surakarta, Indonesia. His research interest is community empowerment and research group is institutional and human resources.

Fitri Susilowati is a Lecturer of Financial Management in Universitas PGRI Yogyakarta. She is also a student in Doctoral Program of Economics UNS.____

This paper is a revised and expanded version of a paper entitled 'Crop insurance scheme development to reduce the negative impact of climate change' presented at *APEA 9th Annual Conference*, Osaka, Japan, 27–28 July, 2013.

1 Introduction

1.1 Background

The world has induced the phenomenon of global warming since 1950 (Treut et al., 2007). Global warming is characterised by an increase in carbon dioxide caused by accelerating economic activity in recent years. Unsustainable economic growth strategies that conduct most of the countries tend to ignore environmental problems. Based on study of Chouaïbi and Abdess (2011) reported that high consumption of electricity energy has affected positively to economic growth in Tunisia. The impact of high economic growth has adverse risks, such as climate change.

The risk of climate change will not only affect national food security but also farmers' welfare. Based on the research conducted by Gravitiani and Suryanto (2017), climate changes have caused 41,704 hectares field in Surakarta to be vulnerable to drought and 62,365 hectares field in Surakarta to be susceptible to flood. The potency of farmers' loss was 207 billion IDR for each planting period when harvest failure.

Ownership of land by farmers in Java are not broad significantly; most of them only have less than 500 m (BPS, 2019). Besides the physical characteristic, their level of education is still low actually and they do not have extensive knowledge consequently. Therefore, they do not have broad market access and the ability to avoid the adverse risks of climate change. Based on this condition, the risk reduction associated with farmers capability is still needed assistance and improvement.

The strategies undertaken by farmers in Indonesia include diversifying crops, such as rice and corn. The other plans are selling products periodically, making loans to the

Crop insurance as farmers adaptation for climate change risk on agriculture 253

informal sector, or eve 51 elling assets that they already have, such as livestock of sale products (Wollenberg et al., 2016; Alam et al., 2017). According to Gravitiani and Suryanto (2017), the reduction in the risk of climate changes in Surakarta Residency was mostly made through shifting assets owned by farmers. Nearly 50% of recognise of farmers that they had to sell their assets to cover losses. Another interesting fact was that 94% of farmers refused to join in to participate in crop insurance. According to respondents, they did not understand crop insurance schemes, and even they did not know that the government provided subsidies for them to pay premiums.

Crop insurance is a type of disaster risk management by transferring risk to other parties. Strategy with portfolio management is still 27 istrained by several factors such as limitation of understanding and knowledge about disaster risk management and climate change. The program to provide the crop insurance scheme is realised by partnering with insurance company. The Ministry of Agriculture conducted a pre-implementation test for crop insurance in October 2012 with an area of 1000 hectares in each area. The succ 27 of this program depends on the accurate market analysis, which consists of the report on the demand side (farmers) and the supply side (insurance company).

Based on the preliminary explanation, this research tried to analysis of how much IDR that farmers want and willing to pay premiums. This analysis is useful as basis for calculating how much subsidy is needed by the government. To increase farmers participation in insurance, an analysis of factors influencing willingness to pay (WTP) for adaptation is also needed. Based on this analysis it can be determined what kind of policies that needed by the government to increase awareness of farmers awareness and guaranty for sustainability of insurance programs.

1.2 Specific objectives

This research aimed to map vulnerable areas to flood and drought in Surakarta Residency. Based on the map, it will evaluate the impact of disaster such as flood also drought on agriculture land. After valuation has been finished, we tried to analyse the variables that determine farmers' choice to make an adaptation. The last objective was to determine the factors that affect to adaptation.

1.3 Urgency of research

Although it has been realised that climate change harms the agricultural sector, risk reduction efforts have not been optimal. Farmers are the most vulnerable because of climate change, so this research focuses on how farmers can reduce the risk.

Crop insurance is a form of adaptation that has been developed in several countries, such as Thailand, China, and Australia. Crop insurance is useful to promote community empowerment because this scheme involves participation of farmers. Thus the role of government will be reduced or even disappear in the long run. Farmers are also will be able to reduce the risk of decline in production and incomes, as well as to secure capital for the next planting season.

2 Literature review

The leading cause of climate change is increasing in the earth's average temperature on earth. It indicates by increasing in the amount of greenhouse gas (GHG) emissions in the atmosphere. Extreme events that can be encountered, for example, an area that is experiencing heating, but other regions experiencing significant cooling. Due to the irregularity of this climate phenomenon, the climate can be colder and hotter than usual. In addition, it can also create chaotic weather phenomena, including erratic rainfall, dramatic changes in wind direction, etc. (Ochieng et al., 2016).

Research on how to cope with changes made by Kang et al. (2017) and Alhassan and Hadwen (2017), both of Kang et al. (2017), Alhassan and Hadwen (2017) state that adaptation strategies develop adaptation strategies for climate change in infrastructure and other resources. Adaptation strategies through the following actions:

- create inventory and eliminate potential risks in land and air resources
- adjust and improve facilities and infrastructure focusing on changes in hydrological and air resource potential management
- enhance marketing systems and production management systems mainly cropping patterns, types and varieties of plants, and soil treatment systems.

Crop insurance products are generally categorised as micro-insurance schemes, which are called to serve small-scale farmers. Farmers with limited land are more vulnerable when they experience crop failure due to climate change. When crop failure, they are more susceptible to disease, accidents, disability, loss of property. Farmers are also vulnerable to unemployment due to limited skills outside the agricultural sector. Furthermore, poverty and vulnerability to risk can cause poor people to drown in worse conditions (Fosu-Mensah et al., 2012).

Peasant communities are considered unable to pay the premiums required in premiums of crop insurance. Fosu-Mensah et al. (2012) also stated that self-insurance is used to copy risks such as selling cattle or goats, jewellery, crop r 65 ves, or doing other work outside the main job in developing countries. At least two research conducted by Ali and Erenstein (2017) and Abugri et al. (2017) showed a similar trend.

2.1 Agricultural insurance (crop insurance)

The agricultural insurance program in Indonesia i 42still in the initial stages of implementation. This program began in 2015 by Regulation of the Minister of Agriculture No. 40/Permentan/SR.230/7/2015 and it was operated in limited regions. Investigation about agricultural insurance, especially in Indonesia, has not been done much as in countries such as Japan and Thailand. The provision of subsidised insurance premiums in Indonesia is also still under evaluation to determine the optimal level.

As the agriculture sector in a developing country, in Indonesia, it is still traditionally 62 ried out, and farmers' ability to avoid risk is still low. This statement is supported by Altieri and Nicholls (2017), Roco et al. (2015) and Reidsma et al. (2010).

Crop insurance as farmers adaptation for climate change risk on agriculture 255

2.2 Previous researches

Sumaryanto and Nurmanaf (2007) have stated that the government's role in the development of agricultural insurance is crucial. The development of crop insurance as influencing inflow requires commitments, policies, programs, reliable and consistent political support (Zaytsev, 2016). The principal pillars of agricultural insurance design include essential elements, primary structure, and necessary requirements. Meanwhile, Wang et al. (2015) stated that the role of the government is recommended to increase the number of agricultural insurance premiums. Part of government is needed because the people's interest in participating in insurance is still low.

The linkages between climate change and food production is very strength. Wheeler and Von Braun (2013) researched the relations of climate changes and crop productivity. Furthermore, Ruminta (2016) explained the negative trend quantity of production of farmers in Bandung regency. Their research indicated the development of adaptation and mitigation for climate changes and agricultural adaptation program have to be prepared until 2050. The results indicated that the changes in air temperature have a more significant potential of a negative impact than the differences in precipitation in affecting the surplus (deficit) of the Indonesian food supply.

Investigation of the probability between agricultural and non-agricultural households to adapt was done by Hazarika and Yasmin (2018). Likelihood or tendency of variables was used as predictive variables such as household variables, main domestic work, access to agricultural income, formal education, years of farming experience, distance to the nearest financial institution, total, total consumption expenditure, and full land ownership. The results of this research were significant financial problems for those who have access to non-agricultural income. Barkah and Raharja (2018) stated from supply side, product of crop insurance should have standardising of pricing and quality of services.

The researches related to the adaptation for natural disaster insurance have been conducted by Kousky et al. (2018) in USA; Quandt and Kimathi (2015, 2016) in Kenya and Wang et al. (2015) in China. Quanth and Kimathi (2015) focused on how the population could adapt because of climate changes and the importance of local knowledge. This research examined which was the most vulnerable whether the three livelihood options are keeping camels, business, or modern agriculture. The results showed that the three types could be maintained for many reasons. Keeping camels were taken because more resistant during the dry season. Business and modern agriculture were not too dependent on the weather, and they can improve food security and income. Local wisdom of the community must continue to be maintained because it makes the community stronger.

The variables used to estimate the WTP amount are carried out by Fahad and Jing (2018). Multiple linear regression models were used to the testing of construction validity and reliability of WTP estimates. These variables are severity, types of plants planted, income levels, education levels, length of farming, and levels of public awareness about climate changes. Previous researches use 33 milar variables that used by Fahad and Jing (2018), they have been done by Suryanto et al. (2012) and Arshad et al. (2016).

3 Research method

3.1 Data

The spatial data is needed to figure out the areas that categorised as vulnerable to floods or droughts caused by extreme weather. The information is included: Regional map of Surakarta Residency with 1:25 000 scale based on RBI; geological map sheet of Surakarta Residency with 1:100,000 scale; data of high point areas in Surakarta Residency; information of roads; information of rivers; information of land use; flood inundation data for Surakarta Residency; river discharge data; data of rainfall in Surakarta Residency; and data of soil infiltration in Surakarta Residency.

This research utilise secondary data generated from various source such as Central Bureau of Statistics (BPS); The Bureau of Meteorology and Geophysics (BMKG); National Board of Planning (Bappenas), Public Work, Ministry of Agriculture, Local Government in Surakarta Regency, and other relevant institutions.

3.2 Sampling method

All farmer household of farmers (HH) who lived in vulnerable area due to climate change in Surakarta Residency are become population. Heads of household were chosen as the unit of analysis because they assumed to be the decision-maker in the family. The number of samples used was decided by following the tables compiled by Krejcie and Morgan (1970) in Sekaran (1992). Based on Krijcie and Morgan table, there were 380 respondents.

3.3 Analysis tools

This research employs several methods such as Economic Valuation using contingent valuation method (CVM) approach.

3.3.1 Geographic information systems

Geographic information system (GIS) method was chosen because in this research it did not try to explain temporal influences and did not require 3D images. GIS in this research was only needed to simulate areas that have a level of vulnerability based on influencing factors. Meanwhile, CVM is a stated preference approximate to asking for willingness to pay for goods/services that have no market price (Abugri et al., 2017; Suryanto et al., 2017; Fahad and Jing, 2018).

3.3.2 Valuation of loss in production

Climate changes impact such as flood will affect to farmers negatively. The number of losses caused by natural disasters can be detected from the switch (decrease) in productivity. Previous study proved that flood and drought may cause total crop failure for farmers as they did in the Southern Kulonprogo, a regency in Yogyakarta Province (Saptutyningsih and Suryanto, 2011) and also in Ghana (Abugri et al., 2017).

The potential of losses that caused by climate change impact can be predicted using the following model:

Crop insurance as farmers adaptation for climate change risk on agriculture 257

$$LP = f(A \times K)$$

(1)

LP: agricultural harvest of potential loss due to climate change

A: land area that is potentially affected by flooding or drought

K: estimation of the expected loss per hectare.

After economic valuation of potential loss that suffered by farmers, the next step is to analyse the factors that affect to avoid the negative risk due to climate change. CVM is an approach to determine the WTP to reduce losses due to flood and drought. CVM is a method to estimate value; especially for respondents to provide the number they want to pay with certain obstacles.

According to discussing of previous research and theory, we tried to analyse to WTP's variables together with other variables. The independent variables include perceptions of disaster risk, income levels of respondents, education levels attained, types of disaster, and county of residence (dummy variables).

Model of WTP equation has been adapted from Arshad (2016). WTP could be predicted by some independents variables as follows:

$$WTP_{i} = a_{0} \sum_{k=1}^{11} \beta_{1} x_{i1} + \beta_{2} x_{i2} + \beta_{3} x_{i3} + \beta_{4} x_{i4} + \beta_{5} x_{i5} + e$$
⁽²⁾

Variables

WTP	=	The amount of IDR that the respondent received to pay the crop insurance premium that can be claimed when the crop fails due to flooding and drought
$X_1 = \text{Percept}$	=	Respondent's perception according to potential risk due to climate change (flood or drought).
$X_2 = Education$	=	Respondent's level of formal education that have been reached.
$X_3 =$ Income	=	Respondent's total income that earned per month including by the earning member of households.
$X_4 = \text{Region}$	=	Dummy variables to distinguish the region vulnerable to drought and floods.
$X_5 = Types$	=	Dummy variables to distinguish the types of droughts and floods

4 Analysis and discussion

4.1 Descriptive analysis and GIS

Based on data Department of Public Works (2010), the total area of Bengawan Solo watershed is $\pm 19,778 \text{ km}^2$; it can be divided into four subwatershed (Sub-DAS). The parts of subwatershed: the first part is Bengawan Solo watershed with a total area of $\pm 16,100 \text{ km}^2$ and the second is Grindulu Lorog rivers and watershed in Pacitan with a total area respectively $\pm 1517 \text{ km}^2$. The third is small basin in the north coast $\pm 1441 \text{ km}^2$ approximately; The fourth is the smallest subwatershed, it namely, Kali Lamong catchment area, with a total area of $\pm 720 \text{ km}^2$.

The Bengawan Solo watershed includes upstream region (Wonogiri, Karanganyar, Sukoharjo, Sragen) and the downstream area around Bojonegoro, Ngawi, and Madiun. The city of Bengawan Solo upstream area and Madiun river covers ± 6072 km² and

3755 km² respectively. The upstream of Bengawan Solo and Madiun River from Merapi volcano (\pm 2914 masl), Merbabu mountain (\pm 3142 masl), and Lawu mountain (\pm 3265 masl), while the downstream that covered by 25 ngawan Solo is \pm 6273 km². Administratively, the watershed of Bengawan Solo covers 17 regencies including Boyolali, Klaten, Sukoharjo, Wonogiri, Karanganyar, Sragen, Blora, Rembang, Ponorogo, Madiun, Magetan, Ngawi, Bojonegoro, Tuban, Lamongan, Gresik, and Pacitan, and three municipalities including Surakarta, Madiun, and Surabaya.

Bengawan Solo watershed is located in a tropical area dry season. It around May to October periodically while rainy season since November – April. The average of humidity is 80%, and the average temperature is 26.7° C monthly. The other characteristics are the monthly average of sunshine approximately 6.3 h, and the monthly average of wind speed is 1.2 m/s (Department of Public Works, 2010).

Based on GIS results in Figure 1, Boyolali and Karanganyar regency are known to have a lower level of risk than other areas in Surakarta Residency. In general, Wonogiri regency has a low-risk level, but some districts are vulnerable to drought and flood. Anticipation can be performed by people who live in the areas exposed to disasters by making adaptation or mitigation.

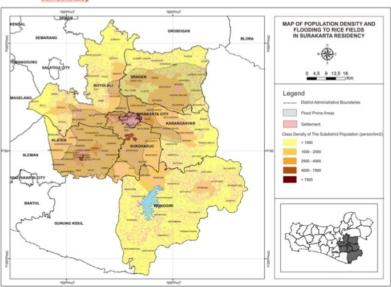


Figure 1 The map of vulnerable area and population density in Surakarta (see online version for colours)

Source: GIS estimation result

Based on Figure 1, although all regencies in the city of Surakarta have the potential to experience the risk of inundation during heavy rain, the riskiest located in Pasar Kliwon District. Most areas in Sukoharjo, Klaten, and Sragen Regency also have the potential to have flood-prone regions, mainly due to high rainfall and overflows from the Bengawan

Crop insurance as farmers adaptation for climate change risk on agriculture 259

Solo River. Sukoharjo and Sragen regencies are vulnerable to flooding because Bengawan Solo passes through these areas.

The vulnerable areas in Surakarta municipality mostly are residential and not paddy fields, area, different from Sukoharjo, Klaten, and Sragen mostly are paddy fields. Analyse of GIS result determine the area vulnerable to flood whether located in paddy fields or resettlement.

The areas with drought risk in Surakarta are presented in Figure 2. Result of GIS was showed that the regions with drought risk, although not as wide as the areas with flood risk, spread in almost all Surakarta areas. Most of the areas with drought risk are rice fields located in Wonogiri Regency, Karanganyar Regency, and Boyolali Regency. Wonogiri is a regency that has the widest area when affected by drought. Meanwhile, Klaten and Sukoharjo are two regency areas without drought risk.

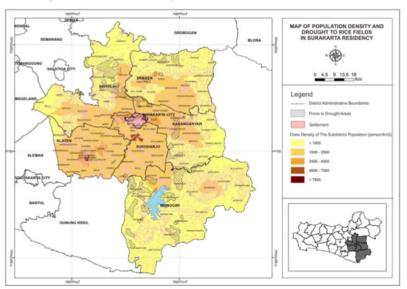


Figure 2 The map vulnerable area for drought and the population in Surakarta Residency (see online version for colours)

Source: GIS estimation result

Crop insurance was offered to farmers as a scheme to decrease their risks due to climate change. When farmers experienced losses in their harvest caused by climate change, then they could claim the insurance company. The questionnaires were distributed to respondents to an advect their willingness to pay a crop insurance premium. The analysis result can be seen in Table 1.

Based on Table 1, as almost the farmers in developing countries, willingness to pay premiums is still low. Majority of the respondents (93.29%) are not willing to purchase the premium of crop insurance and only 6.71% answer yes. Further analysis, in Table 2 shows of options their willingness to reduce the risk of climate change. Their possibilities

are represented through: utilising informal credits, save and sell harvest gradually, private saving from non-farming income. Following are the types of mitigation performed by respondents to reduce the risk of the natural disaster.

Table 1 Identification respondent's willingness to pay crop insurance premium

Category	Willingness	Number of respondents	Percentage (%)
Ι	No	348	93.29
II	Yes	25	6.71
	Total	373	100

Source: Primary data processing

Table 2	Types of adaptation to coping flood and drought in Surakarta residency

No.	Adaptation option	Number of respondents	Percentage (%)
1	Store harvest it in a warehouse and then sell it when needed	57	15.28
2	A reserve of personal funds from the allowance	153	41.01
3	Through informal credit scheme	101	27.07
4	Sell owned cattle	58	15.54
	Total	373	100

Source: Primary data processing

4.2 Economic valuation of losses caused by flood and drought

Based on data from the Village Potential Statistics (Podes) in 2008, it can be seen that the area of land for rice fields is almost the same for housing and yard designation. According to Podes 2008, the total farming area of Surakarta Residency is 526,700 hectares consisting of 169,857 hectares of rice fields or 32.02% of the entire area. Meanwhile, space for housing and yards is 34% and 32% of the total area, respectively.

Potential losses suffered by farmers can be estimated or calculated through the level of disaster risk on agricultural land due to flooding or drought. The level of risk can be measured based on the level of probability and the magnitude of the impact.

Table 3 shows the vulnerable area of rice fields to flood and drought based on GIS estimation. According to Table 3 informs that 36.71% of Surakarta having vulnerable areas to flood is paddy fields, whereas, the areas that have drought vulnerable is 24.54% of the total rice field area. Therefore, the width of the drought vulnerable area is not as extensive as flood vulnerable areas.

The potential loss by farmers in Surakarta Residency is predicted by the amount of squares of areas that are a vulnerable to flood and drought. Calculation the potency of loss is $Qx = f(A \times Pt)$, this formula is modified into $LP = f(A \times L)$, in which LP Potency of Loss, A = the squares of the area, L = the loss per hectare. It was assumed if a farmer's suffer harvest failure per hectare. If the area that vulnerable to flood is 62,364 hectares and vulnerable areas to drought are 41,703 hectares, then the loss can be computed as Table 4.

Crop insurance as farmers adaptation for climate change risk on agriculture 261

Table 3 Agricultural land of flooding and drought risk area in Surakarta residency

Potential risk of flood or drought	Square(ha)	Percentage
Potential risk area to drought	41,703	24.54
Non-potential risk area to drought	128,153	75.45
Potential area to flood	62,364	36.71
Non-potential area to flood	107,492	63.29
Total of agricultural land	169,857	100

Source: Estimation by GIS

Table 4 Potential loss caused by flooding and drought in Surakarta residency

Potential risk of flooding/drought	Squares (ha)	Loss (million IDR)
Potential risk of drought	41,703	83,407
Potential risk of flooding	62,364	124,728
Total		208,137

Source: Processed data

Table 4 indicates that the potential loss experienced by farmers is 208,137 million IDR or about 208 billion IDR per failed harvest. Calculation in Table 4 is based on the assumption that farmers' loss per acre is 2 million IDR.

4.3 WTP of adaptation efforts

Some variables in this model consist of three categories, they are physical, socioeconomic, and farmer's perception. They have been estimated to prove what variables affect WTP adaptation. Physical variables used in this research is squares of paddy fields, then socioeconomic variables are represented by education level and income level. Variables that including into individual perception was used risk perception due to climate change.

Table 5 indicates that respondents' willingness to make adaptation were affected by levels of income, levels of education, types of disaster, and the respondents' residency. Squares of area (ownership of land) and respondent of risk perception did not affect respondents' willingness to perform adaptation expenditures.

The income level has a positive effect on the WTP, meaning that when the respondent's income increases, the WTP will also increase (Wong and Zeng, 2015). The level of education turned out to 60 e a positive influence to increase WTP. The results of this study are following several previous studies, such as Song et al. (2012), Suryanto and Kuncoro (2012) and Rulleau et al. (2015).

The diversity in respondents' location has a significant influence on the willingness to adapt. The respondents living in Sragen Regency slightly have different WTP for adaptation from the respondents living in Karanganyar and Sukoharjo. The difference in the WTP for adaptation is due to the differences in the frequency of flood and drought, occurrence, see also Fan and Davlasheridze (2016).

Two variables that do not affect WTP ar 27 vnership of land and perception of risk. In the study area, the area factor does not have a positive impact on crop insurance

because some farmers only work as farmers, so it is not a decision-maker. Variable of risk perception does not influence considerably to the WTP; it probably can be explained that crop insurance is a new product. As a new product, insurance crop still needs a further introduction and market awareness (Hendrawan and Nugroho, 2018).

	Equation		
	Model 1	Model 3	
Definition of variables	Full Model	Best Model	
Respondent risk perception to climate	0.001	_	
change	(0.507)		
Squares of paddy fields area	-0.000	_	
	(-1068)		
Income level per month	1.058	1.058**	
	(1207)	(21.177)	
Highest education level	0.010	0.003**	
	(1.691)		
Dummy for drought	0.001	_	
	(0.271)		
Dummy for Region 2	0.004	0.006*	
	(0.692)	(1202)	
Dummy for Region 3	0.010	0.125**	
	(1.482)	(2.505)	
Dummy for Region 4	-0.006	_	
	(-0.563)		
	-1813	-1783	
	0.613	0.612	
	0.603	0.607	
	63.618	115.475	
151erocedasticity	Hetero	_	
Multicolinearity	-	-	
	Respondent risk perception to climate change Squares of paddy fields area Income level per month Highest education level Dummy for drought Dummy for Region 2 Dummy for Region 3 Dummy for Region 4	Model 1 Definition of variables Full Model Respondent risk perception to climate change 0.001 Squares of paddy fields area -0.000 (-1068) (-1068) Income level per month 1.058 (1207) Highest education level 0.010 Dummy for drought 0.001 Dummy for Region 2 0.004 (0.692) 0.010 Dummy for Region 3 0.010 (1.482) 0.006 (-0.563) -1813 0.613 0.603 63.618 Hetero	

Table 5 Variables that influence WTP of adaptations efforts

[*significant at level $\alpha = 5\%$ or 0.05, **significant at level $\alpha = 10\%$ or 0.1, (...) = t statistic value].

Source: Primary data estimation result

Levels of education have a significant and positively affect to WTP for adaptation effort. Impact of increasing level of respondent's education will increase the willingness to do adaptation. When the respondents have higher education level, they probably will have wider experience and insights, including in receiving new information on mitigation. Impact of the education level to WTP also be reported by in China (Song et al., 2012; Fan and Davlasheridze, 2016).

This research showed that types of disasters failed to be distinguished amount of WTP significantly for farmers who experience flood and drought. They assumed that

Crop insurance as farmers adaptation for climate change risk on agriculture 263

flood and drought have the same effect on WTP for adaptation. Previous research by Weichselgartner and Pigeon (2015) and Pandey et al. (2018) found that variables of individual knowledge toward disaster risk more significant than different type of disaster risk.

5 Conclusions and implications

5.1 Conclusion

After discussing both of the variables that affect to WTP significantly or not, this research can be concluded that:

The areas that are considered vulnerable to flood are Surakarta, Sukoharjo, and Sragen. Municipality of Surakarta mainly covered by a residential area, therefore the potential loss in the agricultural sector is not significant, different with the area vulnerable to flood in Sragen Regency and Sukoharjo Regency. Meanwhile, the area in regencies that included into vulnerable to drought mostly are located in Wonogiri, Boyolali, and Sragen.

The potential loss experienced by farmers when there a risk of flooding and drought struck is 207,137,000,000 IDR (207 billion IDR). The areas vulnerable to flood and drought, based on SIG calculation, were 62,365 hectares (flood) and 41,704 hectares (drought).

WTP of farmers to do adaptation are the levels of income, levels of education, types of disaster, and the disaster area. The adaptation options was performed through, among others: saving grains in the barn and sell them gradually, using informal credit (neighbour or money lenders), and farming diversified such as cattle. It is recommended to consider the investigation result that most respondents' are not willing to buy premium crop insurance (approximately 95%). The amount of money they were willing to prepare to do adaptation of potential loss was very low at less than 50 million IDR.

5.2 Implication

The areas identified as vulnerable to flood and drought should perform anticipation to reduce the risk of potential loss. The expectations that can be taken are measuring structural and non-structural actions. The structural measures to cope with flood such as the revitalisation and development of dam for Bengawan Solo, while the non-structural measures can be performed through improving the dissemination of disaster awareness. The community can be involved in the mitigation measures integrated into a coordinated mitigation measure by the government, such as disaster insurance.

The potential loss of 208 billion IDR is significant. Most of the farmers with low-income experience negative effect from climate changes. If the damage cannot be anticipated, then farmers may experience a decline in their assets. Climate changes have the potential to decrease the level of farmers' welfare.

Awareness of farmers to do adaptation such as crop insurance is still meager. The farmers are still need improve their understanding for negative impact on climate change. In short term, government policy to support the subsidy for crop insurance are good decisions. Perhaps after three until five years crop insurance has been conducted,

the evaluation for this program is needed. The next research is investigation on potential of moral hazard from respondents according the subsidy program on crop insurance.

Acknowledgements

This part of research is funded by Minister of Research, Technology, and Higher Education (Menristek-Dikti) Republic of Indonesia.

2 References

- Abugri, S.A., Amikuzuno, J. and Daadi, E.B. (2017) 'Looking out for a better mitigation strategy: smallholder farmers' willingness to pay for drought-index crop insurance premium in 44 Northern Region of Ghana', *Agriculture and Food Security*, Vol. 6, No. 1, pp.1–9, https://doi.org/10.1186/s40066-017-0152-2
- Alam, G.M.M., Alam, K. and Mushtaq, S. (2017) 'Climate change perceptions and local adaptation strategies of hazard-prone rural households in Bangladesh', *Climate Risk Management*, 12 Vol. 17, https://doi.org/10.1016/j.crm.2017.06.006
- Ali, A. and Erenstein, O. (2017) 'Assessing farmer use of climate change adaptation practices and impacts on food s 56 ity and poverty in Pakistan', *Climate Risk Management*, Vol. 16, pp.183–194, https://doi.org/10.1016/j.crm.2016.12.001
- Altieri, M.A. and Nicholls, C.I. (2017) 'The adaptation and mitigation potential of traditional agriculture in a changing climate', *Climatic Change*, https://doi.org/10.1007/s10584-013-0909-y
- Barkah, C.S.A. and Raharja, S.J. (2018) 'Analysis of marketing strategies and competitive advantages of two producers special foods 4. garut', *International Journal of Trade and Global Markets*, Vol. 11, Nos. 1-2, pp.87–97, https://41_org/10.1504/Ijtgm.2018.092480
- BPS (2019) Luas Lahan Sawah Di Indonesia, https://www.bps.go.id/linkTableDinamis/ view/id/895, diakses tanggal 24 Agustus 2019.
- Chouaïbi, N. and Abdessalem, T. (2011) 'Causality between electricity consumption and economic growth in Tunisia: policy implications', *Inter* 37 jonal Journal of Economic Policy in Emerging Economies, Vol. 4, Netron pp.211–226, https://doi.org/10.1504/Ijepee.2011.040915
- Department of Public Works (2010) 'No. 266/KPTS/UM/2010 tentang', *Pola Pengelolaan Sumber* 11 Daya Air Wilayah Sungai Bengawan Solo.
- Fahad, S. and Jing, W. (2018) 'Evaluation of Pakistani farmers' willingness to pay for crop insurance using contingent valuation method: The case of Khyber Pat7 unkhwa province. *Land Use Policy*, Vol. 72, pp.570–577, December, https://doi.org/10.1016/j.landusepol. 2017.12.024
- Fan, Q. and Davlasheridze, M. (2016) 'Flood risk, flood mitigation, and location choice: evaluating
 national flood insurance program's community rating system', *Risk Analysis*, https://doi.org/10.1111/risa.12505
- Fosu-Mensah, B.Y., Vlek, P.L.G. and MacCarthy, D.S. (2012) 'Farmers' perception and adaptation to climate change: a case study of Sekyedumase district in Ghana', *Environment, Development* and Sustainability, https://doi.org/10.1007/s10668-012-9339-7
- Gravitiani, E. and Su⁵⁵ hto (2017) 'Valuing the economic impact of flood mitigation in central java, Indonesia', *Journal of Business and Economics Review*, Vol. 2, No. 1, pp.49–55.
- Hendrawan, D. and Nugroho, D.A. (2018) 'Influence of personality on impulsive buying behaviour among Indonesian young consumers', *International Journal of Trade and Global Markets*, https://doi.org/10.1504/IJTGM.2018.092489

Crop insurance as farmers adaptation for climate change risk on agriculture 265

- 20 Kousky, C., Michel-Kerjan, E.O. and Raschky, P.A. (2018) 'Does federal disaster assistance crowd out flood insurance?', *Jor Gral of Environmental Economics and Management*, Vol. 87, pp.150–164, https://doi.org/10.1016/j.jeem.2017.05.010
- Pandey, R., Kumar, P., Archie, K.M., Gupta, A.K., Joshi, P.K., Valente, D. and Petrosillo, I. (2018)
 'Climate change adaptation in the western 49 halayas: household level perspectives on impacts
 and barriers', *Ecological Indicators*, p.84, https://doi.org/10.1016/j.ecolind.2017.08.021
- Quandt, A. and Kimathi, Y.A. (2016) 'Adapting livelihoods to floods and droughts in arid Kenya: loc 10 perspectives and insights', *African Journal of Rural Development*, Vol. 1, No. 1, pp.51–60.
- Reidsma, P., Ewert, F., Lansink, A.O. and Leemans, R. (2010) 'Adaptation to climate change and climate variability in I 19 pean agriculture: the importance of farm level responses', *European Journal of Agronomy*, https://doi.org/10.1016/j.eja.2009.06.003
- Roco, L., Engler, A., Bravo-Ureta, B.E. and Jara-Rojas, R. (2015) 'Farmers' perception of climate 54 nge in mediterranean Chile', *Regional Environmental Change*, Vol. 15, No. 5, 18 https://doi.org/10.1007/s10113-014-0669-x
- Rulleau, B., Rey-Valette, H. and Hérivaux, C. (2015) 'Valuing welfare impacts of climate change 59 oastal areas: a french case study', *Journal of Environmental Planning and Management*, https://doi.org/10. 139/09640568.2013.862492
- Ruminta, R. (2016) 'Analisis penurunan produksi tanaman padi akibat Perubahan iklim di kabupaten bandung jawa barat analysis of decreasing production of paddy due to climate change in bandung district weight va pendahuluan', *Kultivasi*, Vol. 15, No. 1, pp.37–45.

Saptutyningsih, E. and Suryanto (2011) 'Hedonic price approach of flood effect on agricultural and', *Economic Journal of Emerging Markets*, Vol. 3, No. 1, pp.87–96.

22 aran, U. (1992) Research Methods for Business, 3rd ed., Southern Illionis University

- Song, Q., Wang, Z. and Li, J. (2012) 'Residents' behaviors, attitudes, and 53 llingness to pay for recycling e-waste in Macau', *Journal of Environmental Management*, https://doi.org/10.1016/ j.jenvman.2012.03.036
- Sumaryanto, S. and Nurmanaf, A.R. (2007) 'UNTUK USAHATANI PADI DI INDONESIA strategic development of agricultural insurance on rice farming in Indonesia', *Forum Penelitian Agro Ekonomi*, Vol. 25, pp.89–104.
- Suryanto and Kuncoro, M. (2012) 'Risk perception and economic value of disaster mitigation', South East Asian Journal of Management, https://doi.org/10.1222 //seam.v6i2.1319
- Suryanto, S., Kuncoro, M. and Sartohadi, J. (2012) 'Phisical characteristics and disaster risk perception correlation at bantul 58 ency', *Economic Journal of Emerging Markets*, Vol. 4, No. 1, pp.76–86.Retrieved from https://journal.uii.ac.id/JEP/article/view/3177/2891
- Suryanto, S., Gravitiani, E. and Susilowati, F. (2017) Vulnerability and willingness to pay for coping with flood in klaten regency, central descent and descent

Treut, L., S43 rville, R., Cubasch, U., Ding, Y., Mauritzen, C., Mokssit, A. and Kingdom, U. (2007) Le Treut et al_Historical Overview of Climate Change Science.pdf

 Wang, K., Zhang, Q., Kimura, S. and Akter, S. (2015) 'Is the crop insurance program effective in China? evidence from farmers 47 ysis in five provinces', *Journal of Integrative Agriculture*, Vol. 14, No. 10, pp.2109–2120, https://doi.org/10.1016/S2095-3119(14)60842-X

Weichselgartner, J. and Pigeon, P. (2015) 'The r 52 of knowledge in disaster risk reduction', International Journal of Disaster Risk Science, https://doi.org/10.1007/s13753-015-0052-7

Wheeler, T. and Von Braun, J. (2013) 'Climate change impacts on global food security', Science, https://doi.org/10.1126/science.1239402

Wollenberg, E., Vermeulen, S.J., Girvetz, E., Loboguerrero, A.M. and Ramirez-Villegas, J. (2016) 'R 40 ing risks to food security from climate change', *Global Food Security*, Vol. 11, pp.34–43, https://doi.org/10.1016/j.gfs.2016.06.002
 Wong, M. and Zeng, X.Y. (2015) 'Price and quality of remanufactured products related to consumer behaviour', *International Journal of Trade and Global Markets*, https://doi.org/10.1504/jitem.2015.067970

Zaytsev, Y. (2016) 'Diagnostics of foreign direct investments inflow in Russian federation: theoretical and prac4 al issues', *International Journal of Trade and Global Markets*, Vol. 9, No. 2, pp.170–181, https://doi.org/10.1504/IJTGM.2016.076316

Crop insurance as farmers adaptation for climate change risk on agriculture in Surakarta residency Indonesia

ORIGIN	ALITY REPORT	
2 SIMILA	0% 16% 17% 13% student p	APERS
PRIMAR	Y SOURCES	
1	m.scirp.org Internet Source	1%
2	Pankaj Singh, Gaurav Agrawal. "Efficacy of weather index insurance for mitigation of weather risks in agriculture", International Journal of Ethics and Systems, 2019 Publication	1%
3	Edi Cahyono, Tulus Haryono, Budhi Haryanto, Mugi Harsono. "The role of gender in the relationship between abusive supervision and employee's organisational citizenship behaviour in Indonesia", International Journal of Trade and Global Markets, 2020 Publication	1%
4	Holger Schallehn, Stefan Seuring, Jochen Strähle, Matthias Freise. "Customer experience creation for after-use products: A product– service systems-based review", Journal of Cleaner Production, 2018 Publication	1%

- Abid, Mehdi, and Rafaa Mraihi. "Causal relationship between energy consumption and GDP in Tunisia: aggregated and disaggregated analysis", World Review of Science Technology and Sustainable Development, 2014.
- Anu Susan Sam, Subash Surendran Padmaja, Harald Kächele, Ranjit Kumar, Klaus Müller. "Climate change, drought and rural communities: Understanding people's perceptions and adaptations in rural eastern India", International Journal of Disaster Risk Reduction, 2020 Publication

Pedro Augusto Martins Loyola Junior, Vilmar Rodrigues Moreira, Claudimar Pereira Da Veiga. "Collective negotiation of rural insurance in Brazil: conditions, opportunities, and challenges of a model supported by cooperatives", International Journal of Agricultural Resources, Governance and Ecology, 2019 Publication

1%

8

7

5

open.cmi.no

1%

%

9 Yoyon Muzayyin, N.A. Masyhuri, Dwidjono Hadi Darwanto, Efri Junaidi. "Competitiveness and

%

1%

protection policy: the case of Indonesian lobster exports to the Asian markets", International Journal of Trade and Global Markets, 2019

Publication

10	d-nb.info Internet Source	1%
11	Ranjan Kumar Ghosh, Shweta Gupta, Vartika Singh, Patrick S. Ward. "Demand for Crop Insurance in Developing Countries: New Evidence from India", Journal of Agricultural Economics, 2020 Publication	1%
12	Submitted to University of Leeds Student Paper	<1%
13	www.scribd.com Internet Source	<1%
14	pure.iiasa.ac.at Internet Source	<1%
15	akw.apeaweb.org	<1%
16	Submitted to University of Kent at Canterbury Student Paper	<1%
17	Submitted to University of Houston, Downtown Student Paper	<1%
18	Submitted to RMIT University	

19	Kina Stientje Harmanny, Žiga Malek. "Adaptations in irrigated agriculture in the Mediterranean region: an overview and spatial analysis of implemented strategies", Regional Environmental Change, 2019 Publication	<1%
20	www100.uni-graz.at Internet Source	<1%
21	Submitted to Queensland University of Technology Student Paper	< 1 %
22	www.emerald.com Internet Source	<1%
23	media.neliti.com Internet Source	<1%
24	Miao Miao, Tariq Jalees, Sahar Qabool, Syed Imran Zaman. "The effects of personality, culture and store stimuli on impulsive buying behavior", Asia Pacific Journal of Marketing and Logistics, 2019 Publication	<1%
25	Sinta B Sipayung, Amalia Nurlatifah, Bambang Siswanto, "Simulation and prediction the impact	<1%

25 Sinta B Sipayung, Amalia Nurlatifah, Bambang Siswanto. "Simulation and prediction the impact of climate change into water resources in Bengawan Solo watershed based on CCAM (Conformal Cubic Atmospheric Model) data", Journal of Physics: Conference Series, 2018

Publication

Internet Source

26	www.springerprofessional.de	<1%
27	Oliver Fiala. "Natural Disasters and Individual Behaviour in Developing Countries", Springer Science and Business Media LLC, 2017 Publication	<1 %
28	Bambang Sutopo, N.A. Sutaryo, Yoshia Christian. "Empirical study of the determinants on audit reporting timeliness: evidence from Indonesia", International Journal of Trade and Global Markets, 2017 Publication	< 1 %
29	curis.ku.dk Internet Source	<1%
30	journals.ums.ac.id Internet Source	<1%
31	Submitted to University of Lincoln Student Paper	<1%
32	www.neliti.com Internet Source	<1%
33	www.ipcc.ch	<1%

34	Kurdhi, Nughthoh Arfawi, Sri Maria Puji Lestari, and Yuliana Susanti. "A fuzzy collaborative supply chain inventory model with controllable setup cost and service level constraint for imperfect items", International Journal of Applied Management Science, 2015. Publication	<1%
35	Submitted to Massey University Student Paper	<1%
36	Submitted to Universitas Diponegoro Student Paper	<1%
37	Khee Giap Tan, Mulya Amri, Nursyahida Ahmad. "Impact of exchange rates on exports from Indonesia's sub-national economies: an empirical analysis", International Journal of Economic Policy in Emerging Economies, 2020 Publication	<1%
38	"Environment, Climate, Plant and Vegetation Growth", Springer Science and Business Media LLC, 2020 Publication	< 1 %
39	Elvis Dartey Okoffo, Elisha Kwaku Denkyirah, Derick Taylor Adu, Benedicta Yayra Fosu- Mensah. "A double-hurdle model estimation of	<1 %

cocoa farmers' willingness to pay for crop insurance in Ghana", SpringerPlus, 2016

Publication

40	WWW.econstor.eu Internet Source	<1%
41	Submitted to Universitas Andalas Student Paper	<1%
42	Submitted to School of Business and Management ITB Student Paper	<1%
43	Submitted to University of KwaZulu-Natal Student Paper	<1%
44	Abayineh Amare, Belay Simane, Julius Nyangaga, Akalu Defisa, Dereje Hamza, Biriki Gurmessa. "Index-based livestock insurance to manage climate risks in Borena zone of southern Oromia, Ethiopia", Climate Risk Management, 2019 Publication	<1%
45	id.123dok.com Internet Source	<1%
46	Mohamad Harisudin, R. Kunto Adi, Noor Anita Kusuma Pratama. "Performance improvement strategies based on balanced scorecard for rural cooperative: the case of Indonesia", International Journal of Trade and Global Markets, 2020 Publication	<1%



48

Imam Ghozali, N.A. Khoirunurrofik. "Fiscal decentralisation and capital expenditure composition of regional government in Indonesia", International Journal of Trade and Global Markets, 2020 Publication

49

Alpy Sharma, Daizy Rani Batish, Sanjay Kr. Uniyal. "Documentation and validation of climate change perception of an ethnic community of the western Himalaya", Environmental Monitoring and Assessment, 2020 Publication



journals.sagepub.com

51 Cristian Rogério Foguesatto, Felipe Dalzotto Artuzo, Edson Talamini, João Armando Dessimon Machado. "Understanding the divergences between farmer's perception and meteorological records regarding climate change: a review", Environment, Development and Sustainability, 2018 Publication



<1%

<1% <1%

<1%

53	oar.icrisat.org Internet Source	<1%
54	escholarship.org	<1%
55	Nguyen Thi Lan Huong, Yao Shun Bo, Shah Fahad. "Farmers' perception, awareness and adaptation to climate change: evidence from northwest Vietnam", International Journal of Climate Change Strategies and Management, 2017 Publication	<1%
56	researcherslinks.com	<1%
57	hdl.handle.net Internet Source	<1%
58	econpapers.repec.org	<1%
59	es.scribd.com Internet Source	<1%
60	aloki.hu Internet Source	<1%
61	mafiadoc.com Internet Source	<1%
62	amper.ped.muni.cz Internet Source	<1%

63	Nughthoh Arfawi Kurdhi, Siti Aminah, Dewi	<1%
00	Retno Sari Saputro. "Fuzzy random integrated	\
	vendor-buyer inventory model with imperfect-	
	quality items and controllable lead time",	
	International Journal of Services Operations and	
	Informatics, 2017	
	Publication	

64

"Proceedings of the Second International Conference on the Future of ASEAN (ICoFA) 2017 - Volume 1", Springer Science and Business Media LLC, 2019 Publication

<1%

<1%

 I A FACHRISTA. "LIVELIHOOD RESILIENCE OF VEGETABLE FARMERS: EFFICACY OF ORGANIC FARMING IN DEALING WITH CLIMATE CHANGE IN JAVA, INDONESIA", Applied Ecology and Environmental Research, 2019
 Publication

Muhammad Agung Prabowo, Andryan Iswaningtyas, Efrizal Syofyan, N.A. Idris, Ade Sofyan Mulazid, Abdul Hamid Habbe. "Board of directors and CSR disclosure in Indonesian banking industry: does education matter?", International Journal of Trade and Global Markets, 2017 Publication

<1%

Exclude quotes	Off	Exclude matches	Off
Exclude bibliography	Off		

з НА	SIL		LEMBAI IAN SEJAWAT SEBI ARYA ILMIAH : JUR	DA	2 5 NG ATAU <i>PEER REVIEW</i> L ILMIAH*
Judul Karya Ilmiah (artikel)	:	Crop ins Indonesi		on fo	or climate change risk on agriculture in Surakarta residency
Jumlah Penulis	:	4 Orang	(Suryanto, Evi Gravitia	ni, A	khmad Daerobi, Fitri Susilowati)
Status Pengusul	:	Penulis p	pertama / penulis ke 2 / p	enul	is korespondasi**
Identitas Jurnal Ilmiah	:	a. Nar	na Jurnal	:	International Journal Trade and Global Markets
		b. Nor	nor ISSN	:	1742-7541 ; 1742-755X
		c. Vol	ume,nomor,bulan,tahun	:	Vol. 13, No. 2, 2020
7		d. Pen	erbit	:	Inderscience Publisher
		e. DO	L artikel (jika ada)	:	
		f. Ala	mat web Jurnal	:	https://www.inderscience.com/info/inarticle.php?artid=106771
		g. Ter	ikdeks di Scimagojr/Tho	mso	n Reuter ISI knowledge atau di**
Kategori Publikasi Jurnal Ilm (berič pada kategori yang tep			Jurnal Ilmiah Nasiona	l Te	l / Internasional bereputasi.** rakreditasi sional terindeks di DOAJ, CABI, COPERNICUS**

Hasil Penilaian Peer Review :

		Nilai Maks			
	Komponen Yang Dinilai	Internasional/ Internasional bereputasi**	Nasional Terakreditasi	Nasional ***	Nilai Akhir Yang Diperoleh
a.	Kelengkapan unsur isi artikel (10%)	4			3
b.	Ruang lingkup dan kedalaman pembahasan (30%)	12	а 1		11
c.	Kecukupan dan kemutahiran data/informasi dan metodologi (30%)	12			11
d.	Kelengkapan unsur dan kualitas terbitan/jurnal (30%)	12			12
	Total = (100%)	40			37
	Nilai Pengusul = (40% x 37) /3 = 4.933 (Penulis Kedua)				

Catatan Penilaian artikel oleh Reviewer :

a. Kelengkapan dan kesesuaian unsur isi artikel :

- Artikel disusun dengan guideline sesuai yang ditetapkan oleh jurnal dimulai dengan introduction, literature review, method, result and discussion and conclusion. Judul sesuai dengan isi dan substansi
- b. Ruang lingkup dan kedalaman pembahasan :

Artikel cukup bagus dan masih jarang ditulis sehingga menjadi keterbaruan tentang asurasi di sector pertanian. Jumlah referensi yang disitasi sebanyak 34 artikel menjadi tambahan wacana sehingga artikel ini semakin kaya. Implikasi yang ditawarkan juga cukup bagus dan sesuai dengan pokok bahasan

c. Kecukupan dan pemutakhiran data/informasi dan metodologi :

Alat analisis meski sudah banyak digunakan tapi sesuai dengan tujuan yang akan dicapai

d. Kelengkapan unsur dan kualitas terbitan :

Artikel diterbitkan oleh IJTGM jurnal scopus Q2 dengan SJR 0,26

e. Indikasi Plagiat :

Tidak terdapat indikasi plagiarsime ditunjukkan dengan indeks turn it in yg hanya 19%

f. Kesesuaian bidang ilmu :

Bidang ilmu ekonomi lingkungan dan ekonomi pertanian sangat cocok dengan ekonomi pembangunan

Surakarta, 9 Desember 2020

Dr. Izza Mafruhah, SE, M.Si NIP/197203232002122001 Jabatan : Lektor Kepala Pangkat, Gol Ruang : IV/b Unit Kerja : FEB **Bidang Ilmu** : Ekonomi Pembangunan

*Dinilai oleh dua Reviewer secara terpisah **Coret yang tidak perlu ***Nasional/terindeks di DOAJ,CABI,Copernicus

HA	SIL	PEN	LEMBA NILAIAN SEJAWAT SEB KARYA ILMIAH : JU I	IDA	ANG ATAU PEER REVIEW				
Judul Karya Ilmiah (artikel) :			Crop insurance as farmers adaption for climate change risk on agriculture in Surakarta residen Indonesia						
Jumlah Penulis	:	4 C	4 Orang (Suryanto, Evi Gravitiani, Akhmad Daerobi, Fitri Susilowati)						
Status Pengusul	:	Pen	lis korespondasi**						
Identitas Jurnal Ilmiah	:	a.	Nama Jurnal	:	International Journal Trade and Global Markets				
		b.	Nomor ISSN	:	1742-7541 ; 1742-755X				
		c.	Volume,nomor,bulan,tahun	:	Vol. 13, No. 2, 2020				
		d.	Penerbit	:	Inderscience Publisher				
		e.	DOL artikel (jika ada)	:					
		f.	Alamat web Jurnal	:	https://www.inderscience.com/info/inarticle.php?artid=106771				
		g.	Terikdeks di Scimagojr/Thor	nsor	n Reuter ISI knowledge atau di**				
Kategori Publikasi Jurnal Ilmiah									
(beri ' pada kategori yang tepat)			 Jurnal Ilmiah Internasional / Internasional bereputasi.** Jurnal Ilmiah Nasional Terakreditasi 						
					sional terindeks di DOAJ, CABI, COPERNICUS**				
Hasil Penilaian Peer Review :					a 2 cm, chui, coi Ekineus				

		Nilai Maks			
Komponen Yang Dinilai		Internasional/ Internasional bereputasi**	Nasional Terakreditasi	Nasional ***	Nilai Akhir Yang Diperoleh
a.	Kelengkapan unsur isi artikel (10%)	4			2
b.	Ruang lingkup dan kedalaman pembahasan (30%)	12			10
c.	Kecukupan dan kemutahiran data/informasi dan metodologi (30%)	12			10
d.	Kelengkapan unsur dan kualitas terbitan/jurnal (30%)	12			10
Total = (100%)		40			32


Catatan Penilaian artikel oleh Reviewer :

a. Kelengkapan dan kesesuaian unsur isi artikel: Artikel ini sudah sesuai dengan aturan standar penulisan ilmiah dalam International Journal Trade and Global Markets (abstract, introduction, literature review, research method, analysis and discussion, conclusion and implication) (skor=2)

b.Ruang lingkup dan kedalaman pembahasan: Studi ini menganalisis tentang kemauan petani untuk membayar asuransi tanaman melalui kesediaan beradaptasi dan memperkirakan kemungkinan mengalami kerugian sebagai akibat perubahan iklim. Hasil penelitian menunjukkan sebagian besar responden 93 % tidak bersedia membayar asuransi tanaman, maka diperlukan subsidi dari pemerintah. (skor=10)

c.Kecukupan dan pemutakhiran data/informasi dan metodologi : Data yang dipergunakan dalam penelitian ini cukup mendalam dengan menggunakan data primer dan sekunder dengan menggunakan metode kuantitatif seperti GIS, perhitungan kerugian dan ekonometri. (skor =10)

- d.Kelengkapan unsur dan kualitas terbitan : Jurnal yang menerbitkan ini adalah jurnal internasional yang bereputasi dan terindeks scopus (skor=10)
- e. Indikasi plagiat: Berdasarkan tes semiliritas hanya sebesar 20%, maka dapat diinyatakan tidak ada indikasi plagiat.
- f. Kesesuaian bidang ilmu: Sangat sesuai bidang ekonomi/terutama dalam bidang ekonomi pembangunan



*Dinilai oleh dua Reviewer secara terpisah **Coret yang tidak perlu ***Nasional/terindeks di DOAJ,CABI,Copernicus